HABITS: A History A ware Based Wi-Fi In door Tracking S ystem

Eoghan Furey, Kevin Curran, Paul Mc Kevitt

Faculty of Computing and Engineering University of Ulster Magee College, Derry, BT48 7JL, N. Ireland E-mail: {furey-e1,kj.curran,p.mckevitt}@ulster.ac.uk

Abstract- Location Aware Computing (LAC) has become an important area in the field of Telecommunications. The need for computing devices to have knowledge of their surroundings has many applications in the modern world. These range from medical and military to logistical and social. The positioning algorithms that are used are still in a period of rapid innovation with a necessary trade off between accuracy and time consuming calibration. This study will consider movement history along with antenna EIRP (Effective Isotropic Radiated Power) as a means of improving Wi-Fi indoor location estimates. An algorithm for use in 802.11 Wi-Fi networks will be developed with two main aims. Firstly, it will be able to learn from the movement history of the mobile device. This knowledge should improve accuracy when signals are scarce. Secondly it will use prior knowledge of the building structure and of antenna EIRP to differentiate between room and floors.

Keywords: Location Aware, Context Aware, Ubiquitous Computing, Pervasive Computing, Radio Location, 802.11, Wi-Fi, Positioning Algorithms, Fingerprinting, Bayesian networks.

I. INTRODUCTION

Over the past two decades a large number of commercial and research location aware systems have been developed [1].Generally, these systems have one of two goals:

- Providing lower accuracy over a wide coverage area.
- Providing high accuracy (<30cm) in a small area.

Accuracy systems often require extensive infrastructure, many sensors and time consuming calibration. AT&T Cambridge's Active Bats [2] system uses ultrasonic badges and requires one ultrasound receiver to be installed every square meter. Wide area coverage is most famously achieved by using the Global Positioning System (GPS). Α constellation of low orbit satellites cover the Earth's surface. Unfortunately GPS does not work indoors and has limited success in big cities because of the 'urban canyon' effect. Mobile phone companies also have methods of triangulating the position of a user's phone within a particular 'cell'. E911/E112 requirements [3] from the US/EU mean that a phone's location can now be discovered to within 100m in Europe and the United States. Microsoft's Research RADAR system uses ambient 802.11 systems to estimate a user's location. RADAR could have accuracy of up to 3 meters but requires calibrating every square meter of the site to be used. This research aims to improve upon existing work by taking users' movement history into account. It will optimise Self location estimates on Wi-Fi enabled devices by introducing movement history and antenna EIRP (Effective Isotropic Radiated Power) into the algorithm. These will be used in conjunction with existing maps and plans of buildings. In a similar study carried out using GSM [4] it was found that by taking a user's movement history into account, predictions were found to be accurate 93% of the time. While much work has already been conducted to improve the accuracy of these Wi-Fi tacking algorithms, it has almost exclusively concentrated on trying to improve the fingerprinting methods. Improvements at Intel on these algorithms [5] represented only a 20% increase in accuracy over the most basic algorithms. This is because of the major complications with indoor RF interference. For this reason we take a different approach to give the algorithm more accurate positioning capability by telling it the history of movement of Wi-Fi enabled users throughout a building. The newly developed novel algorithm will be run on PlaceLab [6] and tested in a creative technologies software application, where wireless self location is critical, such as mobile gaming, home automation & entertainment, tourist activity or security. The primary objectives of HABITS are to:

• Develop an algorithm to improve accuracy indoors.

• Use the existing PlaceLab software framework to test the algorithm with a large 802.11 network.

• Extend the algorithm to allow for movement and for multiple floors in the building.

• Extend the algorithm to allow for EIRP of the Access Points.

• Implement and test the new algorithm within a creative technologies application which will make use of context prediction to give a building ambient intelligence.

II. PREVIOUS WORK

This section gives a review of related research on location estimation that is relevant to the design and implementation of HABITS.

A. Location Estimation Approaches

GPS uses multiple orbiting satellites to triangulate the position of a mobile receiver on the earth's surface. It calculates location by triangulating the time of flight of transmissions from these satellites to the receiver. A user's position can be tracked to within a few meters and it is this accuracy over a wide geographical area that makes GPS so popular. However, it does have some major limitations. Its coverage and accuracy can vary with factors such as the weather [7], time of day [8] and use in built-up areas [6]. In particular, it does not work indoors [9]. Ultrasonic systems use time of flight of ultrasonic sound chips to triangulate position and work well indoors. The university of Bristol has developed a low cost version of this [10], and an example of its usage is in the 'City Project' [11] where it was used as part of a tour guide system in the Lighthouse museum in Glasgow. Radio Frequency ID (RFID) tags are currently being built into many everyday objects. These tags can give position when they pass close to a reader but they usually need to be a few centimetres away from the reader, making them unsuitable for the purposes of this study. Computer visual techniques are in use in location based systems. One system described by [12] involves the use of special optical markers which a computer can be trained to recognise. Inertia tracking can be used as a means of determining location. Accelerometers can be embedded into mobile devices and these can be used to calculate velocity. Digital compasses can be added to these devices in order to measure orientation. It is important to know what direction you are facing, in order to know what you are looking at [13]. Each of these technologies has its own advantages and disadvantages. It is important to note that they are different in a wide variety of ways including: working indoors or outdoors, cost, potential for interference, resolution accuracy and whether position is determined by the device itself (greater privacy) or by a centralised technology (network). A number of different systems have previously used 802.11 access points as beacons from which to estimate location. Microsoft research group have developed a similar system called RADAR. Bahl and Padmanabhan [14] describe this system as obtaining 1.5m accuracy within a precalibrated area. This was done by constructing a detailed "radio fingerprint" of the 802.11 Access Points (APs) within an office building. The strength of signal detected within a one foot by one foot grid was then used to determine location.

Ekahau [15] has developed a software product that works like RADAR and claims to be able to pinpoint devices to a room level [16]. Both of these products are however expensive and require intense calibration and only work on the precalibrated area. The data required for PlaceLab can be collected while walking or driving. Another system that uses the radio services in the environment is RightSPOT, which was also developed by Microsoft research. RightSPOT uses FM radio signals to determine position [17]. The current accuracy of this system is in the order of km and could not be used for our system. Numerous other indoor location systems have been developed that make use of the sensory technologies discussed earlier but the major drawback with these is that they all require the installation of specialised hardware in the environment to be maintained. The costs of these technologies are also prohibitive making them unsuitable for personal or social applications that are to be used in people's daily lives. They do however offer very high accuracy levels and are therefore used by many commercial organisations. An example of such a system is the LA-200 from Trapeze Networks. This provides a hardware based solution to location tracking. Wireless devices located within the scope of the wireless network may be tracked and located to room level. This system uses the 802.1 network as a means of carrying out the operation and they claim accuracy at 99% with 10 meter precision in fewer than 30 seconds. Many applications utilising location based technologies have recently been developed. There are two major types of these applications. First, those where users do not want to disclose their location to anyone. Mappoint.com [18] is an example of such an application where people may find their own location on a map and be directed to local places of interest. Second, those applications that reveal a user's location to a small group of selected friends. Two examples of these include dodgeball.com [19] and AT&T's developed in mMode's Friend Finder [19]. These notify you if a friend is in the area.

B. PlaceLab

The PlaceLab [6] architecture consists of three key elements as shown in Figure 1.

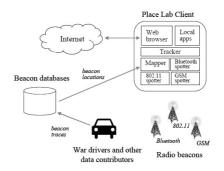


Figure 1: PlaceLab Architecture[6]

These are radio beacons in the environment; databases holding beacon location information and PlaceLab clients that estimate their location from this data. These are now described in more detail.

Radio Beacons

PlaceLab operates by listening for transmissions from wireless networking devices such as 802.11 access points, GSM towers and fixed Bluetooth devices. These radio services are collectively referred to as beacons. Each of these are protocols that assign a unique or semi-unique ID to the beacons. Clients' positions can be determined by detecting these ID's. 802.11 access points can be used to determine

location. The only interaction between the Access Point (AP) and the PlaceLab enabled device is that the device must detect the unique ID and the signal strength. PlaceLab does not require the client to transmit any data nor is it required to listen to any other network user's transmission with 802.11. This is done entirely passively by listening for the beacon frames that are broadcast periodically by the AP. These frames are sent without any form of encryption.

Beacon Databases

PlaceLab database information is contained in a flat text file with tab separated columns - Latitude, Longitude, Service Set Identifier (SSID) and Basic Service Set Identifier (BSSID). This file can be loaded into the PlaceLab database. The client must be able to 'see' a number of these access points to determine location. A minimum of three are required. Merely detecting an AP does not give our client its location. The relevant location information for the AP must be stored in the database. The database plays an essential role in the architecture of PlaceLab. It serves the clients with the beacons location information.

PlaceLab Clients

The PlaceLab clients determine their location from both the database of APs and from making live observations of the radio signals around them. For reasons of portability and extensibility, the client's functionality is divided into three separate elements: spotters, mappers and trackers.

Spotters are the means by which the client observes the real physical world as shown in Figure 2. Other spotters may be used if necessary for the different protocols supported, for example, GSM and Bluetooth.

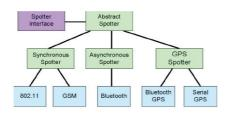


Figure 2: Spotter Hierarchy [6]

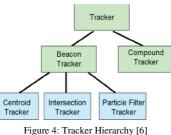
The purpose of the spotter is to monitor the radio signals detected and pass on the ID's of these beacons to other elements of the system. The mappers' purpose is to provide the location of known radio beacons. Latitude and longitude are always provided but it is possible to include other relevant information such as altitude, power of the transmitter or the age of the current data. This data may come from a number of locations.

Wigle.com contains a mapping database for the cities in the United States and while such information is not commonly available in Ireland, a database does exist for the University of Ulster's Magee campus. The PlaceLab MapLoaderGUI is shown in Figure 3.



Figure 3: PlaceLab mapLoaderGUI interface with wigle.net

128 Beacons could be downloaded from this site for the Magee Campus. The accuracy of this database is however uncertain.



The tracker is the "brains" of the system and it uses the information from the spotter and the mapper to estimate the client's position. System understanding of signal propagation and its relationship to distance, location and the physical environment are encapsulated in the tracker. A simple tracker is included in PlaceLab that computes Venn diagramlike intersections of the beacons observed. Also included is a Bayesian particle filter tracker that uses range information for specific beacons. Although this requires more computation, it can give a 25% improvement in accuracy and can also give extra information like speed of movement and direction. Figure 4 shows a Tracker hierarchy diagram. A number of applications have been developed that use PlaceLab. Some of these have been developed by Intel Research and others by the PlaceLab user community. Additional functionality is contained within PlaceLab to use GSM and Bluetooth signals.

Positioning Algorithms С.

A number of different positioning algorithms may be used to determine position. These algorithms are used to translate various signal properties into angles and distances. This data is then subjected to various trigonometric functions to calculate position. Determining which algorithm to use depends on the given ranges and densities of Wi-Fi Access Points. Positioning algorithms may be divided into two main groups. The difference in these groups is that one group depends on an initial 'training phase' to create a more detailed 'radio map' of the area while the second group does not require this phase. This training phase is used to improve the accuracy of the measurement. Algorithms that do not require this training phase include:

Cell ID Based

This uses existing data from the network to identify which cell the user is in. It is mostly used in GSM networks where each area is known as a cell with the base station transmitter at the centre [20].

Proximity/Closest Access Point (AP)

This is similar to Cell ID but is normally applies to Wi-Fi networks. A users' location is given as that of the AP which it is communicating with. This is usually the strongest signal but may not always be the closest AP [21].

Triangulation

All AP's which can detect the signal of the mobile user respond to the network management system with the RSS (Received Signal Strength). The system then maps the coverage circles of each AP that can hear the user with circles representing the border of each AP's signal strength. At least three APs are required. The location of the user is then estimated by applying triangulation which show the location of the user to be at the intersection of the circles [22].

Trilateration

This is similar to triangulation except that instead of using angles, distances are used to perform the calculations. The position of the wireless device is determined as a function of the lengths between each detected AP and the mobile device. At least two (preferable more) APs in known positions must be able to detect the signal from the mobile device [23]. Because of the short wavelength of 802.11 Wi-Fi signals, Triangulation and Trilateration are seriously error prone due to a number of environmental issues with buildings and device interference [24]. These factors affecting the accuracy indoors are: Attenuation: Reduction in RF signal strength as it passes through objects.; Occlusion: When RF signals are completely blocked by objects; Reflection: RF signals reflecting off objects making their paths to a sensor longer, hence giving a different reading.; Multipath: An RF signal can follow multiple paths to a sensor. This can result in different readings from the same sensor, even if the distances are the same. The following algorithms require an initial training phase:

Centroid

This is the simplest of all the positioning algorithms. The Users' position is taken as the centre of all the detected APs. This is the basic method used in the PlaceLab software. In a study [25], the accuracy of this algorithm when combined with Wardriven data was found to be to be approximately 25m but this accuracy was only available 10% of the time.

Particle Filters

Particle filters are sophisticated model estimation techniques based on simulation. This probabilistic approximation implements a Bayes' filter [24]. PlaceLab contains a particle filter. This technique requires two input models: a sensor model and a motion model. These are described by [26]. The sensor model estimates the probability that at a given location a given set of APs would be observed. The motion model then tries to move the particles in a manner that approximates the movements of the user.

Fingerprinting

This is the dominant technique used [24]. An a priori accomplished map is created by collecting signal sample points in the area. Each sample point received contains the signal intensity and related map coordinates [27]. The positioning accuracy achieved using this method in a Wi-Fi network is up to 1m [28]. Pahlavan and Li [29] state that despite providing accurate positioning indoors, WLANs have problems with implementation because they require a reference database for average signal measurements at fixed points throughout a building.

Deterministic Techniques

Signal strength is taken as a scalar value. RADAR uses the nearest neighbour algorithm to infer location [30].

Probabilistic Techniques

The information about the signal strength distributions from the AP's is stored as a radio map and probabilistic techniques are used to estimate user location. An example of this is the Nibble System [31] which uses a Bayesian network approach to estimate location. Research has shown that the probabilistic technique outperforms the deterministic technique [24].

Effective Isotropic Radiated Power (EIRP)

Tsoulos [33] defines EIRP as "the radiated power from the antenna referenced to a theoretical point source". A study by [34] has shown that when applied to GSM networks, taking the EIRP of the antenna into account can improve the median accuracy of the estimates by 71.3m over the accuracy of the Centroid algorithm. This study will take into account the EIRP of each of the Wi-Fi Access Points and will add this variable to the new algorithm to improve accuracy.

D. Models of Traffic Movement within Buildings

Humans typically move about buildings in a particular habitual pattern. A study at the University of Augsburg [39] has used various machine learning techniques and mathematical methods to model these movement patterns. Using these models, predictions of next location of a certain user have been made with 69% accuracy without pre-training and 96% accuracy with pre-training.

III. DESIGN OF HABITS

This study aims to improve upon the accuracy of existing algorithms by including the history of movement of users in the test area. We will use probability functions along with this data to 'predict' the most likely location for regions of doubt, e.g.: which room a user is in or which floor they are on. This will be done by applying the signal strengths to maps/plans of the buildings to improve the overall accuracy. A study at the University of Freiberg [32] has shown that by using similar methods overall accuracy could be improved by 14.3% and estimations of the wrong room and wrong floor could be improved by 69.7% and 50% respectively.

We propose a new tracking algorithm which can be used within the PlaceLab framework. The new tracking algorithm will be able to track sources that are moving and will be able to differentiate between floors. It will make use of the new history based tracking algorithm and will take the Effective Radiated Power (ERP) of the Access Points into account. Figure 5 is divided into two parts. On the top it gives an overview of the context of HABITS. Figure 5 shows how HABITS will still be able to calculate location when Line Of Sight (LOS) is not available to 3 Access Points (APs)

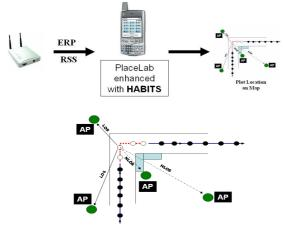


Figure 5: HABITS context and location calculation

IV. SOFTWARE ANALYSIS AND PROSPECTIVE TOOLS

The newly developed algorithm will be tested from within the PlaceLab software platform. This open source code will be manipulated from within the Eclipse [35] IDE. The Wi-Fi signals will also need to be analysed using third party network analysing tools. Versions of these are available for both PDA and Laptop and it is anticipated that both of these will be required. For creation of the algorithm itself and for manipulation of the test data Matlab [36] with the Bayes Net Toolbox BNT [37] will be used.

V. COMPARISON TO OTHER WORK

Table I shows a comparison of the proposed HABITS algorithm with existing location technologies and applications. The table is divided into two parts. The first part considers various location technology hardware and the second considers some of the software systems that may be run on this hardware. Comparisons are made under various headings with the results shown in yellow being the desirable outcome. Considering the hardware options available, 802.11 Wi-Fi is the only indoor one listed with high levels of accuracy that doesn't require specialised hardware and sensors to be installed. Along with RADAR and Ekahau, HABITS run on PlaceLab doesn't require access to the Wi-Fi network that it is using. However, the combination of ERP and movement history means that HABITS will be more accurate and will give location estimations where the others cannot. This system can be used as the basis for future research. Table I shows that while many of the other systems perform well on most of the comparisons, major obstacles such as the ability to work indoors, high levels of accuracy and cost make the HABITS system run on PlaceLab a clear improvement on existing approaches.

TABLE I: COMPARISON OF LOCATION TECHNOLOGIES AND APPLICATIONS

Category	System	Year	Indoor	Cost	Potential for Interference	Resolution Accuracy	Position determinatio	802.11	Calibration
Location Technology	GPS	1970s	No	Low	Low	High	Ϋе	No	No
	RFID		Ye	High	High	High	No	No	Ye
	Infrared		Yes	High	High	High	Ye	No	Yes
	Ultrasonic Time of Flight		Ye	High	Low	High	No	No	Ye
	Bluetooth	1994	Ye	Low	Low	High	Ye	No	Ye
	Inertia Tracking		Ye	High	Low	High	No	No	Ye
	GSM	1980s	Vе	Low	High	Low	No	No	
Location Applications	RADAR(Wi- Fi)	2000	Ye	High	Low	High	Ye	Ye	Ye
	Cricket(Ultra sound)	2000	Ye	High	Low	High	Ϋе	Ye	Ye
	Ekahau(Wi- Fi)	2002	Ye	High	Low	High	No	Ye	Ye
	RightSPOT(F M radio)	2003	No	Low	High	Low	Ϋе	No	No
	LA- 200(Trapeze- Wi-Fi)	2007	Ye	High	Low	High	No	Υв	No
	PlaceLab(Wi- Fi)	2004	Ye	Low	Low	Low	¥е	Ye	No
This Project	HABITS (Run on PlaceLab)	2007	Ye	Low	Low	High	Ye	Ye	Ye

HABITS will extend the use of historical knowledge of the habits of users. The University of Augsburg [38] have completed a study which compares a number of methods of prediction of next location, This study goes further than those at Microsoft's RADAR [30] and at the University of Freiberg [32] in that it's prediction is not just 1 metre ahead of the user but it may be many metres or even floors ahead of the position of the user. An example scenario would be an academic entering the main faculty building in the morning. His movement history tells us that his most likely destination is his own office on the 3rd floor. With this knowledge the system could show a live smooth track of his location. The current market leader Ekahau has a minimum of 5 seconds between location updates [15]. This future knowledge of location could also be used to make the building appear to have its own ambient intelligence. E.g.: Upon entering the building the lift was already waiting for the user, when approaching doors they would open without the need for buttons to be pressed or for motion detection sensors. Upon arriving at his office he would find his computer already booted up and the kettle already boiled!

VI. CONCLUSION

This research is concerned with the development of a more accurate algorithm for Wi-Fi positioning in an indoor environment. Here a basic review of existing location determination approaches and a brief overview of some of the existing location detection algorithms has been completed. PlaceLab, which will be utilised as a software platform in this research, has been outlined. A description of EIRP and its relevance is also included. This will serve as a starting point on the journey to advance location pinpointing techniques through the development of the HABITS algorithm. This algorithm will use the history of movement of users through a building, their habits and knowledge of the various user types as a means of predicting the most likely paths that Wi-Fi enabled users may have travelled. This is necessary as many areas within buildings are RF signal black spots where traditional positioning techniques do not work. It will also consider the EIRP of the access points as a means of increasing the accuracy of the algorithm. The HABITS algorithm compares favourably with other approaches. Movement history along with antenna EIRP has not been previously studied as a means of improving Wi-Fi indoor location estimates. HABITS could be used in either infrastructural wireless networks or could be applied to adhoc wireless networks. HABITS will be tested in a creative technologies software application, where wireless self location is critical, such as mobile gaming, home automation & entertainment, tourist activity or security.

REFERENCES

[1] Hazas, M., Scott, J. & Krumm, J. (2004), "Location-aware computing comes of age", Computer, vol. 37, no. 2, pp. 95-97.

Addlesee, M., Curwen, R., Hodges, S., Newman, J., Steggles, P., [2] Ward, A. & Hopper, A. (2001), "Implementing a sentient computing system", Computer, vol. 34, no. 8, pp. 50-56.

Geer, D. (2001), 'The E911 dilemma'. [3]

Flynn, P., Lunney, T. & McKevitt, P. (2004), Resource Allocation [4] Mobility Location Prediction Model (RAMLPM), University of Ulster,.

Hightower, J., LaMarca, A., Smith, I.(2006), "Practical Lessons [5] from PlaceLab", Pervasive Computing, IEEE, vol. 5, no. 3, pp. 32-39.

LaMarca, A., Chawathe, Y., Consolvo, S., Hightower, J., Smith, [6] I., Scott, J., Sohn, T., Howard, J., Hughes, J., Potter, F., Tabert, J., Powledge, P., Borriello, G. & Schilit, B. (2005), "Place Lab: device positioning using radio beacons in the wild", ProceedingsSpringer-Verlag, , Germany, pp. 116.

Dodson, A.H., Shardlow, P.J., Hubbard, L.C.M., Elgered, G. & [7] Jarlemark, P.O.J. (1996), "Wet tropospheric effects on precise relative GPS

height determination", Journal of Geodesy, vol. 70, no. 4, pp. 188-202. [8] Ashbrook, D. & Starner, T. (2002), "Learning significant

locations and predicting user movement with GPS", Wearable Computers, 2002.(ISWC 2002).Sixth International Symposium on, , pp. 101-108.

Goyal, S. (2005), "WMCSA 2004: 10 Years of Mobile and [9] Ubiquitous Computing", Pervasive Computing, IEEE, vol. 4, no. 2, pp.88-90. [10] Randell, C. & Muller, H. (2001), "Low Cost Indoor Positioning

System", Ubicomp 2001: Ubiquitous Computing: International Coference, Atlanta, Georgia, USA, September 30-October 2, 2001: Proceedings,

[11] Brown, B., MacColl, I., Chalmers, M., Galani, A., Randell, C. & Steed, A. (2005), "Lessons From The Lighthouse: Collaboration In A Shared Mixed Reality System", Proceedings of the SIGCHI Conference on Human Factors in Computing SystemsACM, New York, NY.

[12] Kato, H., Billinghurst, M., Poupyrev, I., Imamoto, K. & Tachibana, K. (2000), "Virtual object manipulation on a table-top AR environment", Augmented Reality, 2000. (ISAR 2000). Proceedings. IEEE and ACM International Symposium on, pp. 111.

[13] Benford, S. (2005), "Future Location-Based Experiences", JISC Standards Technology and Watch.Available at: http://www, jisc.ac.uk/techwatch,

Bahl, P. & Padmanabhan, V.N. (2000), "RADAR: an in-building RF-based user location and tracking system", INFOCOM 2000. Nineteenth Annual Joint Conference of the IEEE Computer and Communications Societies. Proceedings. IEEE, pp. 775.

[15] Ekahau, (2007), <u>ww.ekahau.com</u>
[16] Badman, L. (2006), "Visualize your WLAN [Ekahau's Site Survey 2.2]", Network Computing, vol. 17, no. 16, pp. 38-9.

Krumm, J., Cermak, G. & Horvitz, E. (2003), RightSPOT: A [17] Novel Sense of Location for a Smart Personal Object.

[18] Thrall, G.I. & Thrall, S.E. (2000), "MapPoint and Maptitude Destinations Known", Geospatial Solutions, , pp. 47-49. [19]

Smith, I. (2005), "Social-mobile applications", Computer, vol. 38, no. 4, pp. 84-85.

[20] Trevisani, E. & Vitaletti, A. (2004), "Cell-ID location technique, limits and benefits: an experimental study", Mobile Computing Systems and Applications, 2004. WMCSA 2004. Sixth IEEE Workshop on, pp. 51.

[21] Marsit, N., Hameurlain, A., Mammeri, Z. & Morvan, F. (2005), "Query processing in mobile environments: a survey and open problems", Distributed Frameworks for Multimedia Applications, 2005. DFMA '05. First International Conference on, pp. 150.

[22] Gwon, Y., Jain, R. & Kawahara, T. (2004), "Robust indoor location estimation of stationary and mobile users", INFOCOM 2004. Twenty-third AnnualJoint Conference of the IEEE Computer and Communications Societies, pp. 1032.

Muthukrishnan, K., Lijding, M. & Havinga, P. (2005), Towards [23] Smart Surroundings: Enabling Techniques and Technologies for Localization, Springer.

Kolodziej, K.W. & Hjelm, J. (2006), Local Positioning Systems: [24] LBS Applications and Services, CRC Press.

[25] Curran, K. & Furey, E. (2007), "Pinpointing Users with Location Estimation Techniques and Wi-Fi Hotspot Technology", International Journal of Network Management, vol. 16, no. 6.

Arulampalam, M., Maskell, S., Gordon, N., Clapp, T., Sci, D., [26] Organ, T. & Adelaide, S. (2002), "A tutorial on particle filters for online nonlinear/non-GaussianBayesian tracking", Signal Processing, IEEE Transactions on [see also Acoustics, Speech, and Signal Processing, IEEE Transactions on], vol. 50, no. 2, pp. 174-188.

[27] Zlatanova, S. & Verbree, E. (2003), "Technological Developments within 3D Location-based Services", International Symposium and Exhibition on Geoinformation, , pp. 13-14.

[28] Retscher, G., Moser, E., Vredeveld, D., Heberling, D. & Pamp, J. (2007), "Performance and accuracy test of a WiFi indoor positioning system", JOURNAL OF APPLIED GEODESY, vol. 1, no. 2, pp. 103.

[29] Pahlavan, K., Li, X. & Makela, J.P. (2002), "Indoor geolocation science and technology", Communications Magazine, IEEE, vol. 40, no. 2, pp. 112-118.

[30] Bahl, P., Padmanabhan, V.N. & Balachandran, A. (2000), "Enhancements to the RADAR User Location and Tracking System", Microsoft Research.

[31] Youssef, M. & Agrawala, A. (2005), "The Horus WLAN Location Determination System", Proc. of ACM Mobisys, .

Zhou, R. (2006), "Enhanced wireless indoor tracking system in [32] multi-floor buildings with location prediction", Conference Eunis 2006.

[33] Tsoulos, G.V. (1999), "Smart antennas for mobile communication benefits and challenges", Electronics & Communication systems: Engineering Journal, vol. 11, no. 2, pp. 84-94.

Hubrich, S. & Curran, K. (2007), Optimizing Mobile Phone Self-[34] Location Estimates by Introducing Beacon Characteristics to the Algorithm, Masters edn, Open University.

[35] Eclipse, (2007), www.eclipse.org

[36] Matlab, (2007), www.mathworks.com

Murphy, K. (2001), The Bayes Net Toolbox for Matlab, [37] Computing Science and Statistics, vol. 33, pp. 331-350.

Petzold, J., Bagci, F., Trumler, W., Ungerer, T., (2006), [38] "Comparison of Different Methods for Next Location Prediction", Lecture Computer Science, vol. 4128, Notes in Springer